FRONTIER SNO RIDERS

FRONTIER TIMES

Tour de Frontier

Read along and take a virtual tour of the Frontier Sno Rider trails. With the current lack of riding snow, a look at the trails in snowier times will help take

the sting out of not riding.



Jonathan's in Duanesburg. This is a good launch site as it is just off I-88 and up the hill a couple of miles from the Thruway. You will want a full tank before starting out as it will be a long way before the next fuel stop. There is a Stewart's across the street to handle your fueling.

Downtown Duanesburg

Leave Duanesburg out behind the diner on the north side of Rt 7. S70 runs westbound across US Rt 20 and on to Mott Rd. You will come to the junction of C7B within a mile. Stay right to head for Mariaville. There are many homes located near the trail as you climb up the hill after crossing US Rt 20 again, so please be considerate



Mariaville Country Store

Club Ride Postponed Due To NO SNOW!




Junction of S70 and C7B when riding through.

Just before you reach Mariaville, you will enter the Featherstonhaugh State Forest. There is a lot of wildlife in this area, so be on the look out.

After crossing Batter St. you will come to an intersection, a local trail turns right and will take you into Mariaville. You can grab a bite to eat at the County Store.

(continued on page 4)



February 2012

Inside This Issue:

Calendar of Events page 2 Club News page 3 Trail Log page 3 Front page story cont page 4 Club Sales page 5 Front page story cont page 6 NYSSA News page 7

Connections

Frontier Sno Riders PO Box 133 Duanesburg, NY 12056

Pres Joel Church V.P. Ron Shultes Tres. Tammy Saddlemire Sec. Rich Egan

Newsletter Editor Joel Church E-mail: cato79@peoplepc.com

On the web at: www.frontiersno.com



February 2012

Sun	Mon	Tue	Wed	Thu	Fri	Sat
			1	2 Groundhog Day	3	4
5	6	7	8 Club Mtg Elks Lodge, Esperance. 7pm.	9	10	11
12	13	14Valentine's	15	16	17	18
19	20 President's Day	21	22 BOD Mtg	23	24	25
26	27	28	29			

March 2012

Sun	Mon	Tue	Wed	Thu	Fri	Sat
				1	2	3
4	5	6	7	8	9	10
11 Daylight Saving Time Begins	12	13	14 Club Mtg Maple Inn, East Berne. 7pm.	15	16	17 St. Pat- rick's Day
18	19	20 Spring Begins	21	22	23	24
25	26	27	28 BOD Mtg	29	30	31

Volume 8 Issue 6 Frontier Sno Riders Page 2



Club News

The 70% grant funding from the Schoharie County Trail Fund will be the same allocation as last year. Due to the county forgetting to include the Trail Fund in the 2012 County Budget, the checks cannot be written until the Budget is revised at the next Board of Supervisors meeting on February 17.

A second Snowmobile Safety class was originally planned for February or March, but the Club is waiting to see if there is a demand for another class.

The Super raffle tickets have been selling well. If you would like to help the club and cannot donate time on the trail, this is another way to help out. Come to a club meeting to pick up tickets.

Board members Bob Meyer and Gerry Lenseth have volunteered to co-chair the club elections this year. If you are interested in running for office or a board position, please contact them. Elections are held in April.

Landowner permissions continue to come in for the local trail to Sloansville. Once all landowners are signed on, the trail will be submitted for grant funding next season. This should allow C7F to once again connect through Frontier from Cave Country to Town of Florida.

All club Skandic groomers now have electric/ hydraulic actuators. These units operate much easier and quicker than the old units.

Three of the groomers are getting new seat covers and the 08' Skandic had a new battery installed.

The New Holland has new tracks installed.



Trail Log

East Berne - Trails need snow, a lot of it. Currently looking at 2 possible reroutes for S70 to Thacher Park. Work to be done before end of May.

Knox - A section of C7B near Rt 146 has been temporarily rerouted due to logging in the woods there. Use caution as trail comes down pipeline and crosses road. Obey the STOP signs and check for traffic.

Esperance/Sloansville - Be sure to stay on the marked trail in the village of Esperance. Do not ride on sidewalks and keep noise and speed to a minimum.

Duanesburg/Delanson - All trails are ready to go, just need snow. C7E has a new wider section up through Cooley Heights. This route is a much easier climb. Do not use the old steep trails! They are closed for good.

Burtonsville - Trails are ready, signs are up. C7E up through Charleston SF may have reroute, watch for signs to the changes.

Mariaville - Skyline culvert is all installed. Trails were open officially for 24 hours! Next kiosk to be installed at junction of C7B and local trail to Mariaville.

Help Your Club!

Sell Super Raffle Tickets Today!

Fund Drive For A New Groomer Underway



(conituned from page 1 - Tour)

Heading back out to C7B takes no time, stay right at the junction and ride west. The trail passes the Indian Lookout Country Club and then winds thru
Mariaville Peat.



Mariaville Motorsports

After crossing Rt159 + Rt 30 you will come to Mariaville Motorsports off your right across Rt 30 from the trail. Stop in if you need sled parts or service for your ride. Parking is also available here for a nice starting point.

Now continuing on north along C7B you will climb a hill and then leave Frontier's trail system. This next area used to be maintained and part of



Junction of C7B and C7F



KARL L. PRITCHARD Owner

PRITCHARD ENTERPRIZES

Used Car Sales - Towing - Repair

159 Knox Gallupville Road Berne, New York 12023 Phone: (518) 872-0111 Cellular 424-1413

Frontier, but to help out a new club starting up, this area was released to the Town of Florida club.

Follow C7B until you reach the junction with C7F. There is a kiosk located here on top of the hill. Bare left on to C7F and ride down into the valley of the Schoharie Creek.

The trail crosses the Mill Point bridge then runs up to another junction. If you turn right and go less than a mile you will come to the Meadowbrook



Tavern. This is The Meadowbrook another good spot to refuel your appetite.

Turning back south you will pickup C7E and re-enter the Frontier area upon crossing Rt 161. Shortly the trail climbs a steep hill and runs along the western ridge above the Schoharie Creek. This section of trail is the most remote part of Frontier passing through the Lost Valley and Charleston State Forests.

(continued on page 6)





Support Your Club — **Merchandise Available**


The Club is now selling baseball caps with the Club's logo on it. Come in 5 colors; Black, Navy, Royal, Red & Camo. Each sells for \$13. Sweatshirts sell for \$20, knit caps (navy or black) sell for \$12. All available at Club meetings. Get'em quick! (new caps and shirts will be coming.)











Maple Inn

64 Main Street, Off Rte. 443, East Berne, NY 12059

518-872-9433 | www.mapleinn.net

Hours: Open 7 Days • Kitchen Noon-9pm • Bar Noon-Til ?

New Club Shirts

An order of new logo club shirts may be available at the next club meeting. Sizes range from small to extra large. All feature the new logo.



2012 Super Raffle Tickets

are now on sale. Please come to a club meeting and pick up yours. They are easy to sell and half the proceeds go to the Club. 1st Prize Choice of 2012 Polaris Rush 600 or 2012 Ski-Doo MXZ600 or 2012 Arctic Cat F570 2nd Prize Choice of 2 remaining snowmobiles 3rd Prize Remaining snowmobile 4th Prize \$2000 Cash 5th Prize \$1315 Triton Trailer XT-10-101 6th Prize \$1000 In-stock groomer track parts 7th Prize 1 Day Professional Adirondack Guide 8th Prize Woody's Complete Traction Package Drawing April 21 2012 NYSSA Forum, Lake Placid, NY Donation \$5.00 per ticket Total of 50 prizes to be awarded! So get out there and sell for the Club!

GENERAL CARPENTRY

Home Improvements

Pole Barns
 Sheds
 Decks
 Roofs

• Structural Repairs of Buildings, etc. • Back Hoe Work

— FREE ESTIMATES —

Duncan W. Schanz Knox, NY

518-872-7046

(conituned from page 4 - Tour)



Charleston S.F. bridge

After traveling a number of miles, you will come upon an intersection for a local trail heading west to Charleston Four Corners. Staying on C7E you will

come out of the woods into a field and then see another intersection. Turning right on this local trail will take you down to Sloanville. There is a Mobilmart there with food and fuel available. If you were to continue west from Sloansville, you would be leaving Frontier and entering Cave Country on





Looking south from above Sloansville

Now then, heading back up to C7E take a right to head to Esperance. The trail winds its way downhill through the out skirts of the village then

quickly crosses the Schoharie Creek on the US Rt



Scott's Printing Company (518) 895-2752

Commercial Printing • Business Cards Typesetting • Rubber Stamps • Tickets Wedding & Social Stationery

5539 Western Turnpike Duanesburg, New York 12056 Scott Rowley Owner



20 bridge. On the east side you will find a Stewart's Shop and the Hillview Tavern. Good food and fuel will keep you going.



Looking up Cooley Heights

Riding east on C7E to Delanson you will

cross US Rt 20 twice before coming down Cooley Heights into the village. Here you will cross the railroad tracks and then climb the twisty trail up to Rt 7 by the Duanesburg Elementary school.

Just under a mile and you will reach the junction with C7B. This is a good place to check the kiosk and see where we have ridden.



Junction of C7B and C7E

(To be continued next month, the southern side)



NYSSA NEWS

Thurman Connection trails in Warren Co.

I just received word that the Thurman Connection club has lost the previously approved trail system connection to Warrensburg. A sad loss to that ADK community, for sure. Anyone planning a ride in that area needs to make alternate plans to gain access between Speculator and Lake George.

ADK snowmobile lawsuit dismissed

Good news. No response yet if the Adk Council will appeal. See link below for more info;

http://www.uticaod.com/news/x498808031/NY-court-rejects-lawsuit-against-snowmobile-plan

Jim Rolf Statewide Trails Coordinator New York State Snowmobile Assoc.

Club Membership Down Statewide

It's not news to anyone that membership in the Clubs is suffering this season due to the lack of snow across the state. As a result, registrations are also down, affecting the Snowmobile Trail Fund.

Big News: DMV has just rolled out online snowmobile registration for out-of-state registrants only. This is a test, so that eventually all sleds may be registered online! (NOT YET -- some day). This info is from the NYS DMV website: "NYS Registration for Out-of-State Snowmobile: For non-residents of NYS with snowmobiles registered in their home states to apply for a NYS snowmobile registration which is required to operate the snowmobile in NYS. A temporary NYS registration is issued at the end of the transaction for immediate operation of the snowmobile in NYS. The transaction is not available to NYS residents. http://www.dmv.ny.gov/OOSNO/default.html "

Anne O'Dell NYSSA General Manager



Pink Ribbon Riders Snow Run 2012

The Pink Ribbon Riders Snow Run 2012 is being held February 10 and 11, 2012 in Old Forge, and as you know, Pink Ribbon Riders is one of NYSSA's "Charities of Choice".

We are asking the help of a few people this year if anyone has connections to bakeries or places that sell baked goods..

We are in hopes that if we reach out to a few people and each person can get one or two items donated that they bring with them to the NY event.... we can cover our desert..

Please keep us posted if you can help on this or if you have a lead we can try.. thank you! Jody McKay

Co Founder and Director, Pink Ribbon Riders.

Sleds For Sale

99'-500XC 1700 miles 98'-700XC 5200 miles

both sleds run 100%, both have brand new covers

trailer is a 2004 flow, invested \$7,500 in all



Asking \$3,000

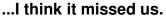
Call Mark at 518-857-2865

Trail Boss Contacts

Brian Buchardt	Berne	872-1878
Ron Shultes	Knox	872-2526
Tom Rulison	Esperance	875-9229
Rich Valletta	Duanesburg	895-2425
Jerry Schoening	864-5576	
John Scrima	Burtonsville	875-6078



Think Snow!











Visit

www. NY Snow mobile Webmap. com

for the latest online trail maps that you can download to your GPS and or smart phone. Sign up for a premium account and you will help put money in the Frontier grooming operation.